



FRIDAY 16 JUNE 2023

Ipm-7pm Bib Pick Up / Event Registration,

The Salty Dog Cafe, 47 The Esplanade, Torquay



SATURDAY 17 JUNE 2023

BUS > Fairhaven SLSC to Torquay (pre-booked marathon competitors only) 6.30am

6.30am - 8am Late Bib Pick Up, race start line @ Salty Dog Cafe,

located opposite Torquay Bowls Club, Fisherman's Beach, 47 The Esplanade, Torquay

*NOTE: bib pick up at Torquay for half mara closes at 9.15am

8.15am Marathon race briefing at the start line at Torquay

8.30am **Marathon START (individual and team runners)**

9.45am **BUS** from Torquay to Point Addis (pre booked half marathon competitors only) 9.45am BUS from Fairhaven SLSC to Point Addis (pre booked competitors only)

9.45am-10.45am Late Bib Pick Up, Point Addis Checkpoint

10.45am Half Marathon race briefing, Point Addis Beach (south side)

Ham Half Marathon START at Point Addis Beach (south side) II.I5am First Marathon runner expected to finish at Fairhaven SLSC (CR: 2:51:17) 12.15pm First Half Marathon runner expected to finish at Fairhaven SLSC (CR:1:19:31)

1.30pm **BUS** return to Torquay (pre booked competitors only) 3pm **BUS** return to Torquay (pre booked competitors only) **BUS** return to Torquay (pre booked competitors only) 4pm

MEALS & MUSE Food and coffee served all day inside the cosy confines of the fully licensed Fairhaven

Surf Lifesaving Club. MELODY MOON playing live muse 12.30pm - 3.30pm.

THERAPY

presents

BROOKS

TRAIL MARATHON

Torquay - Fairhaven

No, not that kinda therapy - rather the good folk at **Beyond** are offering massage services in a post-run recovery tent. Get some.

Beyond

7PM **AFTERPARTY**

Leave some limbo in your legs 'cause our awesome EIGHTIES COVERBAND, Bliss will be belting our your funky favourites from around 7pm at The Aireys Inlet Pub, which will serve up food and awesome beer all day and runners can

redeem a FREE BEER (remeber to bring and show your race bib)!



featuring live 80s coverband BLISS...from 7pm

BOOKINGS ESSENTIAL FOR DINNER



























Level vert and let distance eat your dust in the Catamount 2, featuring the all-new SkyVault propulsion plate — engineered to help enhance uphill efficiency so you can reach the summit sooner.



Shop now at brooksrunning.com.au

BUS LOGISTICS

Organisers are providing a LIMITED bus service*, primarily allowing runners without support to be able to run what is an end-to-end event.

NOTE the logistics of the buses have been arranged so as to *disuade* people from parking at Pt Addis (start of the half marathon) as there is limited parking there (and you get fined if you park out of legitimate bays - you've been warned!).



NOTE there is a ticketed cost for this bus service, which was payable when you entered online. Prebooking was required. You will not be able to use the service on a walk-up basis!

NOTE the BUS DEPARTURE TIMES for the services taking runners from Fairhaven and/or Torquay to Point Addis for the start of the half marathon HAVE BEEN CHANGED. Departure for those services are now at 9.45am (more sleep in!) so there's a touch less waiting around at Pt Addis.

FAIRHAVEN to TORQUAY (MARATHON START LINE)

6.30am Bus leaves Fairhaven Surf Lifesaving Club
7am Bus arrives Salty Dog Cafe, Torquay.

TORQUAY to POINT ADDIS (HALF MARA START LINE)

9.45am Bus leaves Torquay start line, from out front of The Salty Dog Cafe

10am Bus arrives Point Addis (Half Mara Start, Start for Leg 2 relay team runner)

FAIRHAVEN to POINT ADDIS (HALF MARA START LINE)

9.45am Bus leaves Fairhaven Surf Lifesaving Club

10am Bus arrives Point Addis (Half Mara Start, Start for Leg 2 relay team runner)

FAIRHAVEN SLSC to TORQUAY

1.30pm Depart FSLSC 3pm Depart FSLSC 4pm Depart FSLSC

IMPORTANT NOTE TO HALF MARATHONERS

There are NO BUSES that return to Point Addis. If you park your car at Point Addis it is your responsibility to arrange transport back there. Curbside parking restrictions (and fines) apply.

INDEPENDENT PUBLIC TRAVEL

There is a local minibus service, Ride The Wave, that can be booked for private transport although teaming up with others is recommended as a trip back to Torquay is \$100+. Call 0459 149 447. There is also a VLine Bus from Fairhaven to Torquay / Geelong at 1.54pm and 4.28pm. Check timetable HERE.





It is the runner's responsibility to have some idea of where you are going!!

If you end up knee-deep in the southern ocean, you have gone too far left (apart from that bit where the high tide is a bit bitey - you have to deal with that). If you end up with cars speeding by you on the Great Ocean Road, you have gone too far right. Stay inbetween the two and you'll get there...

Tour de Trails is pumped to again welcome **Capra** to the fold to sort out our mapping with App functionality, including being able to track your progress on courses, even when out of mobile range!

Capra is an App-based software that helps race directors easily share the information participants and support crews need to know. Participants use the mobile app that is available on both app stores and you can also see the mapping on the event website

Not only does it show the event route and aid stations, it also shows a few good coffee stop suggestions (support crews), where the Aireys Pub is (very, very important), where supermarkets and pertol stations are - pretty handyl.

DOWNLOAD THE APP AND SCAN THE Q-CODE TO ACCESS THE SURF COAST COLLECTION. Trust us, the CAPRA APP is your best friend

DOWNLOAD IT

find out more at www.capra.app

OTHER COURSE NOTES

NO...there will be NO 'Kilometres to go' markers. That just ain't trail running. And I know, I know it's de riguer in road circles, but you're here to experience TRAIL RUNNING, right? So let's do things the trail running way :-).

NO CUPS AT AID STATIONS... what, the repetitive stickers didn't give it away?! Guidelines mean this year's event will be paper / plastic cup free. So you may as well take a hydro pack, running bottle, water belt or collapsible cup with you and cup-free to minimise some waste is the way of the future so you may as well get used to it.

YES... there will be **Stailwind** and water at all aid stations.

code SURFCOASTI5%

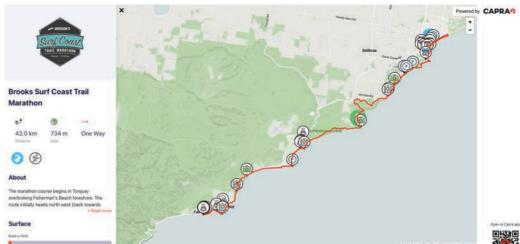


www.tailwindnutrition.com.au



O-CODE SCTM **FULL MARATHON**

O-CODE SCTM





CAPRA IS USFFUL FOR...

- ⇒ Race route maps that are easy to update if the course changes. GPX files can be downloaded directly from Capra maps used on event websites. Maps can be printed from websites too.
- ⇒ Detailed elevation profiles and terrain detail for race preparation.





Swipe finger along elevation profile for specifics

Check you've got the latest course info using the refresh button

- ⇒ Maps that works offline in remote areas for additional safety during the event as part of mandatory gear lists.
- ⇒ On-course info such as aid stations, marshall points, cut off points, junctions, spectator points.
- ⇒ Event weekend logistics info such as bus stops, expo location, festival events.
- ⇒ Community partners that event managers would love visitors to support.
- ⇒ All these points on the map can be bookmarked to make it easy to find them on race day as needed. For example, racers can pinpoint a spectator point they're keen to see supporters at.
- ⇒ Individual maps and/or the event collection are easy to share with friends, family and supporters for weekend away planning.



\$40 FOOTWEAR VOUCHER

Active Feet is a podiatry based footwear store offering a great range of exercise, work and casual shoes!

We look forward to seeing you soon!


active feet



CODE: SCTM40
Valid until 30.10.23

*Offer valid on adults shoes lot in conjuction with any other offer.







1 X NO GAP

WITH PRIVATE HEALTH INSURANCE

OR

50% OFF

VIDEO RUNNING ASSESSMENT



Voucher valid until 30 Oct 2023

Scan here for more in

DROP BAGS

There will be a drop bag service with drop zones at Torquay (Tour de Trails trailer), Point Addis (look for one of the Race Director's SUVs) and the finishline (down the ramp at the rear of the Surf Life Saving Club.

MARATHONERS can drop gear at the start, labelled to be dropped at the halfway mark or the Finish. **HALF MARATHONERS** can drop a bag at Point Addis (their start), and have it marked for the Finish.

PLEASE CLEARLY LABEL YOUR BAG (no boxes) WITH NAME AND THE LOCATION IT NEEDS TO BE TAKEN TO. WE WILL NOT TAKE RESPONSIBILITY FOR UNLABELLED BAGS (ALTHOUGH WE WILL HAVE SOME TAGS AVAILABLE).

The Finish line drop bag zone will be located down the ramp undeneath the REAR of the Fairhaven Surf Lifesaving Club.

TEAM MARATHON COMPETITORS:

Team marathoners have more logistics to think about. Here's the dot point rundown:

BIBS: each runner gets the same bib number differentiated with a 1 or a 2 (i.e. 901-1 and 901-2).

Both bibs need to be picked up at one of the registration sessions (Fri Ipm-7pmThe Salty Dog, Torquay) and Sat 6.30am-8am, The Salty Dog Cafe, Torquay). We suggest for the sake of organisation, that you both get your bibs on Friday. Team members MAY pick up the bib on behalf of their other team runner. IT IS THE RUNNERS' RESPONSIBILITY TO HAVE THEIR CORRECT BIB NUMBER.

TEAM RUNNER #1

Team Runner #1 needs to be at the start of the full marathon course, with bib on, ready for race briefing 15 minutes prior to race start. Team Runner #2 can be present also, but it is not necessary. Team Runner #1 will finish their leg at Point Addis, just shy of 20km later. They will need to get themselves from Point Addis to the finish line. The changeover time will register from when Team Runner #2 crosses the timing mat located at the pedestrain trail gateway at the east side of the car park. We request that Team Runner #2 DOES NOT CROSS THE TIMING MAT PRIOR TO RUNNER CHANGEOVER.

TEAM RUNNER #2

Team Runner #2 must get themselves to Point Addis transition zone by 10.45am (earlier if you are a late registration pick up). You can do this one of two ways:

I. catch the event-supplied buses (*pre booking required*) from Torquay or Fairhaven (both depart at 9.45am).

2. drive and park (leaving your car for your team mate to pick up and drive to the finish - remember to arrange what to do with key handover!!). THERE IS LIMITED PARKING at Point Addis and it is a decent walk to the start. We suggest the bus system, though it must be pre-booked.

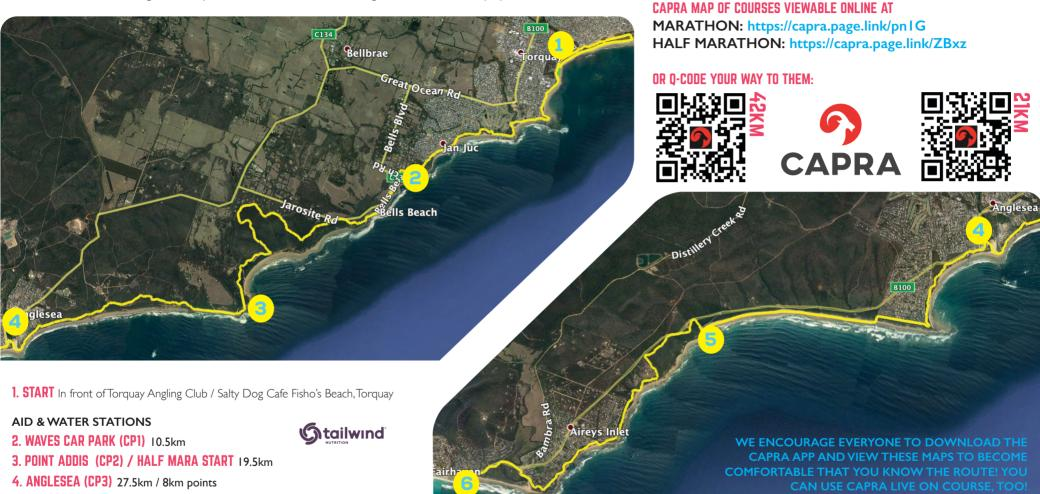
BOTH RUNNERS

It is possible for both team runners to cross the line together, Team Runner #1 can meet Team Runner #2 on the beach stretch approaching the finishline.



THE SURF COAST TRAIL MARATHON COURSE IS BASED ON THE EXACT ROUTING OF THE SURF COAST WALK. A general tourist map with good general information can be found at:

www.surfcoastwalk.com.au. NOTE: we start at The Salty Dog Cafe / Fishermans Beach and DO NOT head all the way to Point Impossible rather we do an out-and-back along the beach and then along the footpath above the beach, heading back towards Torquay.



ROAD CROSSING: There is only one main road crossing along the length of the route, being at Point Addis Car Park although it is within a closed section of road. The remainder of the route is as per the Surf Coast Walk. There are a few car park crossings: Point Danger (Torquay); rear Torquay SLSC; rear Jan Juc SLSC; Point Addis; Anglesea. Please exercise caution when crossing these points – stay alert, stay safe.

ROUTE MARKING: As the SCW is already marked with excellent signage, there will be little need for much added trail marking, keeping environmental noise to a minimum. Organisers will ensure all 'decision points' are, however, adequately marked and/or have a marshall on site. If in doubt, keep the ocean to your left and the Great Ocean Road to your right. DON'T cross either threshold! And you'll get to the finish line eventually.

- 5. URQUHARTS BEACH (CP4) 34.5km / 15km points
- 6. FINISH FAIRHAVEN SLSC with use of facilities



*NOTE: as a trail marathon, there are not as many aid stations as a road marathon, Runners MUST carry a hydration pack or bottle or collapsible cup as THERE ARE NO CUPS AT AID STATIONS. We urge runners to be as self sufficient as possible.

MARATHON START



LATE REGISTRATION: 6.30-8.15am // **BUS ARRIVAL** (from Fairhaven) 7am

RACE BRIEFING: at start arch: 8.15am

START TIME: 8.30am

COFFEE ON SITE: The Salty Dog Cafe serving from 6am

SPECTATOR VIEWING: watch the runners run back past the start line, just in front of The Salty Dog Cafe

approx 20 mins + after start.

WAVES CAR PARK CP1 - 10.5KM



CHECKPOINT is located on runner's right as you come across Waves Car Park, about 1km PRIOR to Bells Beach. HYDRATION and some NUTRITION. **PLEASE** be mindful of public using this space – the footpath running down left of the car park is narrow. Watch your footing as you head down the stairs onto Bells Beach.

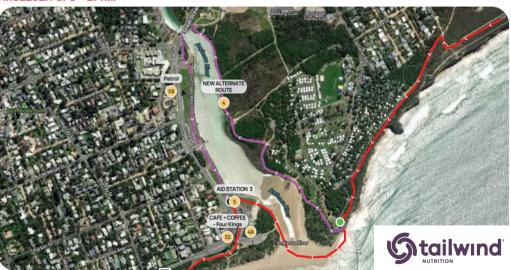
HALF MARATHON START / CP2 - 20KM



LATE REGISTRATION: 9.45-10.45am // BUS ARRIVAL (from Torquay & Fairhaven) 10.15am RACE BRIEFING: at start arch THE BEACH: 10.45am. Allow ten minutes to walk down to beach, it is quite congested. PLEASE GIVE WAY TO MARATHON RUNNERS COMING THROUGH ON SAME PATH.
PARKING: we urge people NOT to park at Pt Addis; there isn't much space! If you must, please park

PARKING: we urge people NOT to park at Pt Addis; there isn't much space! If you must, please park your car further up Point Addis Road in the enclaves or on the road verge. You cannot park at the far end of Point Addis. **Note park in legal bays only. Fines will apply.** HYDRATION & NUTRITION available.

ANGLESEA CP3 - 27KM



CHECKPOINT is located on parkland on the Anglesea Riverbank. HYDRATION and some NUTRITION. PLEASE be mindful of public using this space. After the CP, you will cross the car park entrance - please take care.



Our new movement partner, Beyond, is offering participants \$10 off an initial appointment at any Beyond clinic, located in Blackburn, Hawthorn, Windsor, plus in OFFER Newtown (Geelong) and Ocean Grove. www.movebeyond.com.au





UROUHARTS BEACH CP4 - 34.5KM



CHECKPOINT is located to the left within the car park. Be mindful of cars. HYDRATION & NUTRITION. are available The trail then heads away from the rear of the car park. NOTE: NO USE OF TOILETS HERE AS THEY ARE CLOSED.

FINISH



After dropping down onto the beach you will run another 200 metres to the finish arch located halfway up the stairs. Yes.. up teh stairs. Interesting, eh? How're the calves?

There are **showers** available downstairs - please be guick and mindful that there aren't many! There will be a recovery tent with remidial services offered for minimal donation upstairs, provided by Pro Feet Podiatary / Torquay Sports Medicine.

Beyond

Enjoy the hospitality of the Club with hot food served, the bar open and coffee available. PLEASE NOTE that we are guests of Fairhaven Surf Lifesaving Club and lucky to enjoy their facility (and its view!); be respectful and treat their premises with care.





LET TAILWIND ENDURANCE FUEL
KEEP YOU MOVING WITH THE RIGHT
MIX OF CALORIES, ELECTROLYTES
AND HYDRATION.

GET TO YOUR GOAL WITH TAILWIND





DISCOUNT OFFER YOU CAN GET

5 % DISCOUNT on your next purchase by using code

SURFCOASTI5%

www.tailwindnutrition.com.au

WEATHER

One week out and the weather is predicted to be (drum roll) ... okay! A low of 10 degrees Celsius and a high of 16 degrees during the day, with no rain predicted for run window.!This prediction as of Monday 12th June. Things can change! We STRONGLY RECOMMEND that you run with a small hydration pack or similar that has carrying capacity for a wet weather jacket (wind and water proof) and/or a midlayer for warmth. Please consider carrying these as a matter of precaution and comfort. We also suggest ensuring you have something warm ready to change into at the finishline.

aturday 17 June								^
Y	Rainfall							
From	1:00 AM	4:00 AM	7:00 AM	10:00 AM	1:00 PM	4:00 PM	7:00 PM	10:00 PM
50% chance of more than (mm)	=	-	: -	776	-	-	17 8	1.00
25% chance of more than (mm)	=	=	92 70	17.0	1 -	-		-
10% chance of more than (mm)	=	-	25.75	750	0.00	9 70 0	. .s	1 .7 2
Chance of any rain	5%	5%	5%	5%	5%	5%	5%	10%
	Temperat	tures						
At	1:00 AM	4:00 AM	7:00 AM	10:00 AM	1:00 PM	4:00 PM	7:00 PM	10:00 PM
Air temperature (°C)	11	10	10	12	16	15	13	12
Feels like (°C)	6	5	5	7	10	10	8	7
Dew point temperature (°C)	5	4	4	5	5	6	6	6

TIDES AND SAFETY

WE WON'T SUGAR COAT THIS - TIDES AND SWELLS ON THE SURF COAST CAN BE DANGEROUS.

They rise, they crash, they suck you out. This year is the equivalent of a King Tide - not

technically one - but it's a 1.6m+ high tide (at 11.27am). That's high.

There are 2 main pinch-points to be aware of:

- ANGLESEA: at O'Donohue's (far end of Melba Parade), after running down stairs on to Urquharts Beach.
- SUNNYMEADE BEACH: the short (50m) section after popping out onto Sunnymeade Beach (nearing Aireys Inlet).

PLEASE BE CAREFUL. We will have marshalls at all spots.

Do not run on the dunes at O'Donoghues - they are sensitive and out of bounds.

get a Surf Coast Event



ANGLESEA Trail Running Series Race 3



LORNE **Surf Coast** Wonderfalls



ANGLESEA The Sound Doctor: 3 live music gigs



28 AUG-02 SEP

BELLS BEACH World Surf League Longboard Classic



5-6 AUGUST

Surf Coast

9-10 SEPTEMBER

LORNE Amy's Great Ocean Road Gran Fondo



Winchelsea Community Market

FIRST SUNDAY OF MONTH 9AM - 1PM

Torquay Farmers Market

EVERY SATURDAY 8.30AM - 1PM

Lorne Market 10 JUN, 4 NOV 9AM - 4PM

Anglesea Riverbank Market

5 NOV 9AM - 4PM

Aireys Inlet Market

11 JUN, 9 JUL 9AM - 1PM





SurfCoastEvents

SurfCoast_Events

COURSE CHANGES

AS PER PREVIOUS PAGE. THERE ARE SEVERAL LOCATIONS WHERE FROM APPROX I I AM - I PM (HIGH TIDE) WHERE WAVES AND WATER CREATE AN INCREASED RISK FACTOR THAT REQUIRES SPECIAL ATTENTION. THEY ARE:

ANGLESEA # I (image right): usually, runners exit onto the beach via a walkway at the rear of the Anglesea Caravan Park. This year, due to water inundation at the head of the estuary and depth issues, we cannot run across the head of the estuary. Therefore, runners will be directed to follow the Surf Coast Walk Trail around the rear of the Caravan Park, further up the northern side of the estuary all the way to the Great Ocean Road and the pedestrian bridge pathway across the water (southern side - do not cross the road!). Follow the footpath back down the other side of the estuary, until you meet the Anglesea Aid Station - you will be welcomed by the awesome crew from Surf Coast Trail Runners!



ANGLESEA #2: at O'Donohue's (far end of Melba Parade), after running down stairs on to Urguharts Beach.

There is no work-around here. We will have a marshal stationed at this point monitoring the swell for the 11.30am high tide. They may direct you to HOLD and wait for an adequate lull in the swell before directing you to run on the beach. Please follow instructions.

SUNNYMEADE BEACH: the short (50m) section after popping out onto Sunnymeade Beach (nearing Aireys Inlet). Again, there is no work around here. We will have one of our race directors stationed here from 11.30am. They will direct you how to approach the short crossing from one set of stairs to the other where you will then head up to safety of the car park and onwards along the Surf Coast Walk.

FINISH (image right): As you approach the finish, you no longer drop onto Fairhaven Beach. Instead, veer to the right up a concrete ramp (red line), which will lead you to the main event HQ).



FINISH LINE NOTES

PRESENTATIONS - APPROX 2.30PM

Overall winners, second and third place (male/female) for the marathon and half marathon will be given trophies and prizes. First placed overall team only. There are no prizes for category winners but some spot prizes for all.



SHOWERS

There are limited shower facilities at the FSLSC available for participants to use. PLEASE be considerate and make your showers quick, lest there be massive queues! No weeing in the shower, yeah?!

FOOD & DRINK

There will be snack meals coffee and booze (over 18 only) served on a rolling basis throughout the day a inside the Club. We urge you – due to COVID – to always maintain social distancing.

There will be a live acoustic musician, Melody Moon, playing in the afternoon.



HYDRATION WILL BE PROVIDED AT THE START, FINISH AND AT EVERY CHECKPOINT PASSED THROUGH (SEE COURSE MAP EARLIER FOR DISTANCES AND LOCATIONS).

Each CP will have both water and TAILWIND, a unique hydration, electrolyte and nutrition product fairly new to market. TAILWIND will be placed at every checkpoint in a range of flavours. TAILWIND is a clean tasting, reliable ultra fuel made from simple ingredients that don't cause stomach issues.

ALL YOU NEED, ALL DAY. REALLY! WWW.TAILWINDNUTRITION.COM.AU



Keen to be in "the know" with events happening on the Surf Coast?

Head to:

www.surfcoastevents.com.au



ORE DETAILS OR TO BOOK: CHRIS@TOURDETRAILS.COM // 0430 376 62

WWW.TOURDETRAILS.COM





IMPORTANT NOTES FOR ALL RUNNERS WITHDRAWAL AFTER REGISTRATION BUT BEFORE RACE START

If any runners needs to withdrawal AFTER you have picked up your bib, you need you to notify the Race Director (number on back of your bib), preferably by texting your name and bib number and/ or calling/leaving a message. If you do not, we will think you are out on course and when you do not pass over the finishline, we will send out the search party (this happened at a recent event and they were visited at I am by a police divvy van – best you tell us!).

RUNNER WITHDRAWAL DURING RACE

If any runner needs to withdrawal, please YOU MUST notify a Race Director (number on back of bib), preferably by texting your name and bib number and/or calling/leaving a message. Additionally (but not instead of!) give your name and bib number to a marshall.

FIRST AID

You and our marshals are not expected to perform any first aid beyond basic care and comfort in the event that a runner has a medical issue. Your first duty is to ensure you are not in any danger. Then ensure the runner is not in any immediate danger and is warm. Once you are confident that they are stable, for most non-life threatening medical issues (i.e. rolled ankle, torn calf), call the Race Director. If the medical incident is a life-threatening emergency (i.e. snake bite) call 000 immediately and follow instructions, ensuring you let them know the incident has taken place as part of an event where Endurance Medical Services is in attendance and you have a Race Director to report to.

COMMUNICATIONS

Runners can choose to run with or without their phones. Some positions on the course get low to no phone service, but most of the course gets some (Telstra has the best coverage with other carriers getting less so). If you are involved in a serious medical incident, need to withdraw, or any other problem occurs on course (such as yoiu come across tampering of course markings etc.) Please report in to the Race Director or a marshal immediately. DO NOT LEAVE THE COURSE WITHOUT NOTIFYING THE RACE DIRECTOR YOU ARE DOING SO, if it is before crossing the finish line. Please leave your mobile phone on and have handy in the hours after the event has finished should we need to contact you.

RESULTS

View results and splits (halfway only) via the weblinks. www.tomatotiming.racetecresults.com



VOLUMBERS

A HUGE THANKS TO OUR AWESOME TEAM OF VOLUNTEERS, FROM REGO, TO MARSHALING, TO MANNING THE AID STATIONS – YOUR RUN DOESN'T HAPPEN WITHOUT THEM, SO PLEASE, WHEN YOU SEE A VOLUNTEER ON COURSE, GIVE THEM A SHOUT OUT, SAY THANKS, BECAUSE YOUR GREAT RUN IS MADE ALL THE BETTER AND SAFER BECAUSE OF THEM DONATING TIME AND ENERGY TO BE OUT THERE ON COURSE FOR YOU! LEGENDS, ONE AND ALL.

MERCHANDISE

SCTM 2023 TEE



LIMITED MERCH WILL BE AVAILABLE AT FRIDAY BIB PICK UP AT SALTY DOG CAFE

ALL MERCH WILL BE AVAILABLE INSIDE THE FAIRHAVEN SURF LIFESAVING CLUB FROM 12 NOON.

SCTM VARSITY BASEBALL CAP



TRAIL PUNK TEE



PAST SCTM TEES (LIMITED)





ONE LIFE MANY TRAILS TEE

ONE LIFE MANY TRAILS RUNNING SOCKS



ONE LIFE MANY TRAILS HEADSKINZ






WHO'S COMING? With airfares getting a tad astronomical and people's time more limited, we thought we'd find a more 'local' but still exotic running adventure for you. Echoing our Coast to Coast in England, we have found an awesome run route from the north coast of Bali to the south. This is Bali as you have never known it. Okay, so the accommodations all have pools and cocktails - that part will be familiar.

27th MAY - 2 JUNE 2024 // \$3400 TWIN SHARE ALL INCLUSIVE ON GROUND

BOOK YOUR PLACE NOW - LIMITED TO 12 GUESTS - CONTACT MISH@TOURDETRAILS.COM



HERE ARE A FEW REASONS YOU'LL LOVE TAILWIND NUTRITION!

ALL NATURAL

NO DYES, PRESERVATIVES
OR 4-SYLABLE TONGUE
TWISTERS!

NO GUT BOMBS

TAILWIND'S FUEL
MATCHES WHAT THE GUT
IS DESIGNED TO ABSORB

COMPLETE ENERGY

USE AS YOUR SOLE FUE SOURCE WITH A PERFEC CALORIE, ELECTROLYTE AND HYDRATION RATIO



MII D TASTE

CLEAN AND LIGHT FLAVOUR THAT YOU WONT TIRE OF

TAKE WHAT YOU NEED

100-CALORIE SCOOP
ALLOWS YOU TO ADJUST
TO SUIT YOUR NEEDS

CLEAN

JUST POUR, SHAKE, AND GO! MIXES AND RINSES CLEAN FROM YOUR PACK OR BOTTLE

FOR DURING



REHYDRATE

REHYDRATE AFTER EXERCIS

REBUILD MUSCLES

3X MORE COMPLETE PROTEIN THAN WHEY TO REBUILD DAMAGED MUSCLE TISSUE



REPLENISH GLYCOGEN STORES

MADE WITH THE OPTIMAL AMOUNT OF CARBOHYDRATES TO RESTORE ENERGY LEVELS







16 SEPT **2023**

ANGLESEA VICTORIA

// 100_{KM}

50км

// 100km







COMPETITOR PHOTOGRAPHY

Photos of you doing your thang will be available for direct purchase, via the creative couple at The Eventurers, Ian and Velta. They will be out on course at several key photo points (hello you with the Split Point lighthouse in the background, or sprinting along Bells Beach!). So smile, look strong, puff the chest, earn that place on the mantlepiece in the 'good' photo frame!

The Eventurers will email you after the event to see if you want any images.

Check your junk email folder in case it gets filtered. Or try this link:

WWW.THEEVENTURERSTRAVELPHOTOGRAPHERS.COM.AU





FREE BEER!!!??

Every participant (over 18yo) can get a free pot of Salt Lager over the weekend when they clebrate the run at the Aireys Pub, in Aireys Inlet, not far from the finishline. Cheers to that!

Save and take your race bib to the pub to receive your free beer!



SALT - BREWING CO. -



RACE BIBS

Check 'em...each colour race bib denotes a different race category, and there are race details and emergency information for each competitor to fill in on the rear IMPORTANT NOTE: You need to wear your bib on the outermost garment, plainly visible, preferably on the front, for the timing sensors to work.



MARATHON - YELLOW



HALF MARA - GREEN



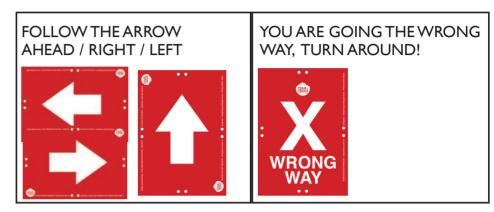
TEAMS MARA - RED



REAR - ALL

SIGNAGE

On course your will note a range of signs (other than the permanent Surf Coast Walk signs, which also give you indication of where to run). You may also see some bright pink bunting / ribbon – it will be letting you know you are on course. The event specific signs and their meanings:



A NOTE RE:TRAIL MARKING AND WAYFINDING

Part of trail running is about using the landscape to tell you where you should be going – navigation (albeit we are not talking compass skills here!) is part of trail running. The course will be LIGHTLY MARKED with signage and ribbons only placed at 'decsion points' (typically junctions). In between these critical areas, DO NOT EXPECT MARKING. Be confident that the trail beneath your feet is leading you the right way. There will be long stretches without any marking. It is YOUR RESPONSIBILITY to have a look at the map online and familiarise yourself with the course to help you navigate. Also, please keep your wits about you and think about what you are seeing in terms of navigation: in other years we have had some signage vandalism on course, including purposely swapped out wrong way and arrow sign that would have sent people in the wrong direction. Be wary. Be sensible. Know the general course before you start running.



OFFERS OF AWESOME

15% OFF

TAIL WIND NUTRITION

Use promo code: SURFCOAST 15% Buy at: WWW.TAILWINDNUTRITION.COM.AU

20% OFF

ENTRY TO AFTERGLOW NIGHT TRAIL RUN ENTRY TO WILD MOUNT BEERIPMO

Enter before 31st July.

Use promo code (for both): SCTMEarlyBird22

Enter at: WWW.AFTERGLOWTRAIL.COM.AU

WWW.WILDMOUNTRUN.COM

\$40 OFF

EVERY ADULT SHOE PURCHASE AT ACTIVE FEET

Use promo code: SCTM40

See: WWW.ACTIVEFEETGEELONG.COM.AU

\$10 OFF

ANY FIRST TREATMENT AT BEYOND

Mention Surf Coast Trail Marathon at

WWW.MOVEBEYOND.COM.AU

20% OFF

ALL SHOES A THE HAPPY RUNNER

Mention Surf Coast Trail Marathon in store

1/15 Bell Street, Torquay

WWW.THEHAPPYRUNNER.COM.AU

FREE POT OF BEER

THE AIREYS PUB

Take your race bib to the bar any time over the event weekend!Book a table for a meal at the afterparty WWW.AIREYSPUB.COM.AU.COM.AU









Beyond







TAILWINDS ENDURANCE FUEL KEEPS YOU MOVING.

CALORIES, ELECTROLYTES, AND HYDRATION TO KEEP YOU



GRAB YOUR TAILWIND NOW!

JUMP ONLINE TO www.tailwindnutrition.com.au AND USE EVENT CODE SCTM15% FOR 15% OFF YOUR NEXT PURCHASE

Valid till 10 July 2023



































TRAIL MARATHON